ROAD SAFETY AUDIT OF STATE HIGHWAY RJ SH 12

Abdul Rahoof¹, Bipin Kumar Singh² ¹M.Tech Scholar, ²Head of Department Civil Engineering Department, NIMS University Rajasthan, India.

Abstract: There has been enormous development of road network and road traffic in India. While it is useful for the economic and social advancement of the nation, it has acquired its wake the issue of road accident bringing about damage and fatalities to road clients and its own social negative externalities separated from human enduring. Investigation of road network and geometric component are fundamental to handle issue of accident in a city. Additionally, quick development of population combined with expanding economic actives , especially in the urban zone assume a critical part for the enormous development in engine vehicle, which is one of the essential elements bringing about road accident. The past reviews are checked on and induction is drawn from the review .accident prediction models are produced by taking traffic volume, population, vehicle proprietorship and change figure as parameter. This venture manages the review the branch of knowledge State High 12 for investigation of parameters like walker office, traffic light managment, cut of roads, junction point on roads, and so on.

Keywords : Road Safety, road maintenance, traffic lights.

I. INTRODUCTION

India is aggravating and road traffic wounds (RTI) have been growing over the span of late years (Figure 1). This may be most of the way in light of the development in number of vehicles on the road yet generally as a result of the nonattendance of encouraged proof based course of action to control the issue. These information show that the amount of fatalities has continued growing at around seven for every penny a year over the earlier decade beside all through the most recent few years.

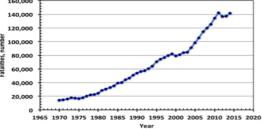
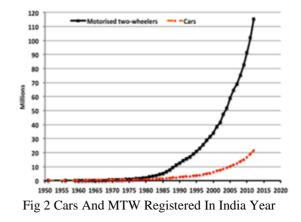




Figure 2 demonstrates the improvement of individual engine vehicles enrolled in India by year as shown by authority information (Transport Research Wing, 2014). The official selection information over address the amount of vehicles in authentic operation since vehicles that go off the road due to age or distinctive reasons don't get ousted from the records. This is in light of the fact that individual vehicle proprietors pay a lifetime cost when they buy an auto and don't de-enroll their vehicles when they garbage them.



II. RELATED WORK

Gaurav Pandeya [1], Dinesh Mohanb[1], K. Ramachandra Raoc, [1] investigates the possible purposes behind low fatalities in three-wheelers (auto rickshaw) passing on schoolchildren in India. The information was accumulated as First Information Report (FIR) from adjacent police headquarters from 2007 to 2012 and video-practical reviews were done on four vein lanes experiencing Ludhiana, Punjab, India. Outlines were in like manner done on one subarterial road close school zone which was used by three-wheelers passing on schoolchildren. The objective of the review was to investigate the hypothesis that drivers demonstration differently while taking after or overpowering three-wheelers on adolescents. Various researchers passing have investigated the effect of voyagers on the driver of a similar vehicle, yet there was no proof of any review which inspected the effect of youth explorers on near to vehicles. It was found that mind-boggling vehicles keep up more fissure while taking after or outperforming three-wheelers passing on children when stood out from those not passing on children. It was moreover found that this effect is more unmistakable at speeds higher than 40 km/h. Of course lighter vehicles keep the most important flat and longitudinal hole to generous vehicles and three-wheelers without youths independently. KaviBhallaa, Dinesh Mohanb[2] suggests that prosperity of children more energetic than 10 years on motorized two-wheeled vehicles (MTWs) in low-and focus wage countries gets critical thought from overall road security advocates. In any case, there is insignificant observational proof open to depict the span of the issue. Thusly, we manufactured a people level database of road development hurt estimations disaggregated by age (< 5, 5-9, 10 + years) and technique for transport. Our database included mortality information from 44 countries and 5 Indian urban groups, and mending office affirmations from 17 countries. The MTW fleet in these settings reached out

from 2% to 70% of each and every enrolled vehicle. We watch that children under 5 years touched base at the midpoint of 0.05% (SD 0.13%) of all road development passing's, and 5-9 year olds found the center estimation of 0.11% (SD 0.25%). Without a doubt, even in areas with high ordinariness of MTWs, energetic adolescents required at most 1.5% of all road movement passings and 5.8% of all MTW passing's. Young children were a barely greater degree of all road movement passings in countries where MTWs were more essential. Regardless, in the wake of changing for people age structure, this effect was not any more selfevident. The rate of adolescent road action wounds that are a direct result of MTWs extended with growing MTW utilize, however at a much lower rate. Our disclosures recommend that children may be at lower peril from MTW crashes than officially expected, and most likely at a lower risk than as individuals by walking. Additionally studies are relied upon to clear up the essential segments that control peril of road customers. Dinesh Mohan[3] prescribed that to grasp the essential parts that are inclined to influence road traffic loss rates in generous urban zones far and wide in the accompanying couple of decades. Material and Methods. Road traffic setback information for 56 urban groups the world over and for urban zones with a people of more critical than 100 000 in the USA were assembled and analyzed to fathom factors impacting contrasts in loss rates. Comes about. There are wide assortments in loss rates transversely over pay levels and inside near vocations levels. The threat contrasts by a part of around 20 between the best and the most detectably dreadful urban zones. These illustrations appear to demonstrate that it is inadequate to have the most secure vehicle and road advancement to ensure low road traffic setback rates. City structure, secluded offer split, and introduction of drivers and individuals by walking may have a significant part in choosing setback rates, despite approval, vehicle crashworthiness and road diagram. Dinesh Mohan [4] proposed that avery gigantic number of high wage countries (HICs) have been assessing the costs of road auto crashes throughout late decades. The systems used and costs alloted have created a ton of talk and common contention, particularly because of the inconvenience of putting cash related qualities on desolation and persevering. Estimation of quick and variant costs of wounds, passings and mischief on account of road auto collisions started in the 1970s and various such examinations have been done in USA and Europe The rule focus of assessing costs has been to give an objective mechanical assembly to help in choosing more cost - convincing countermeasures for road prosperity moreover to legitimize utilizations for the same. In any case, faultfinders like Hauer request the greatly basic principles of cash sparing favorable position examination where human lives, anguish and continuing are incorporated. Specialists like Hauer working around there take the position that putting a cash related quality on human life is ethically unsuitable.

MANISH.D.KATIYARI [5]India has a road arrangement of a normal 3.3 million km, which passes on very nearly 65 for every penny of freight and 85 for each penny of voyager movement. The road development is evaluated to create at a yearly rate of 7-10 for every penny, while the vehicle masses

is creating at a rate of 12 for each penny for consistently. A Road Safety Audit (RSA) subjectively gages and reports on potential road prosperity issues and recognizes open entryways for changes in security for all road customers. The Road Safety Audit contains security gauges to the blueprint of another or a reestablished road portion, to check relentless occasion of accidents or to reduce their reality. In this envision examination of one of the real vein road of Nagpur city will be endeavored. The region of eagerness for the examination is Wardha Road from Morris College Square to Airport Intersection. The roadway passes on critical measure of action for the span of the day and it has number of conflict centers, for instance, focalizing of development from flyover. A separated examination of Wardha Road will be finished from the point of view of security and supplemental examination as for the action improvement and disaster examination will in like manner be performed. The endeavor hopes to recognize needs, making alleviating frameworks, improving open relations, enhancing legitimacy of the lanes and figuring the mishap rate of intersection point or length of roads.

III. ROAD SAFETY AUDIT

Road safety survey is a formal methodology for autonomous appraisal of the accident potential and likely safety execution of a particular blueprint for a road or traffic plan - whether new advancement or a change to a present road. Road safety sway appraisal is a formal framework for autonomous evaluation of the imaginable impacts of proposed road or traffic plans, or to make sure extraordinary plans that impact wily affect road traffic, upon accident occasion all through the road framework whereupon traffic conditions may be impacted by the plans. These two strategies engage the abilities of road safety building and accident examination to be used for the anticipation of accidents on new or adjusted roads. They thus supplement the utilization of these same aptitudes to diminish the occasion of accidents on existing roads by technique for neighborhood safety plans, when in doubt as minimal exertion measures (ETSC, 1996).

The aim and nature of a safety audit:

In safety surveys "The fundamental goal is to guarantee that all new expressway plans fill in as securely as is practicable. This suggests safety should be viewed as all through the whole planning and improvement of any wander" (IHT, 1996). More particular focuses are:

To limit the number and earnestness of accidents that will happen on the new or changed road;

To maintain a strategic distance from the probability of the plan offering ascend to accidents elsewhere in the road arrange; and to engage an extensive variety of customers of the new or adjusted road to see unmistakably how to use it securely. Whatever the explanation behind the plan, a safety survey dependably starts with a road layout. An audit is proposed to recognize potential road safety issues by taking a gander at the plan as however through the eyes of the potential customers of various sorts, and to make proposals for taking care of these issues by applying the standards of road safety engineering (AUSTROADS, 1994; Danish Road Directorate, 1993; IHT, 1996). This suggests an audit goes considerably more distant than just evaluating regardless of whether the important configuration standards are legitimately associated.

IV. METHODOLOGY

The site was gone to and it was watched that a few features pertaining to road safety also change. Inside the chose extend many safety insufficiencies were recognized to limit accidents and save the road clients. Also overhauling of traffic signal is required. There has been a combination of urban and rural traffic at the two intersections outlined, so many changes, for example, legitimate installation of the signage's, painting road markings, making the footpaths free from encroachments, authorizing traffic laws, expelling illegal merchants from the main carriageway and so forth should be executed.

General Observations And Safety Recommendations:



Fig 1 Unsignalised intersection and Zebra crossing faded away



Fig 2 Zebra crossing faded away






Fig 3 Vehicles moving in wrong direction

Field Inspection And Checklists:

The Road Safety Audit team directed the RSA with the goal to recognize potentially dangerous roadway or traffic feature of the freeway operating condition, as w ll as potentially misleading or missing information by the application of safety standards of positive guidance and self-explaining roads while seeing the potential impact of human factors, for example, road customers' limitations in cap abilities or unfamiliarity. The freeway was examined in daylight and at near t-time in wet and Dry conditions and incorporated all developments at each interchange. Inspections were planned uring typical or recitative traffic conditions, The RS A revelations were recorded in the R SA report together with recommendations for implementation. The RSA recommendations were actualized not long after the RSA was done.

Speed Of The Vehicle:

The speed is important factor for the accident generally max accident is caused by the speed of the vehicle. The road standards are allowing speed 50kmph.The average speed of vehicle s was 60-80 Kmph at the road. In the event that the speed of the vehicle is under 50kmph than it's kept in great. It is fair when t he speed of the vehicle is more than 50kmph and it is poor when speed is more than 80k mph. According to Indian Road Congress specification, it is necessary to give road bump necessary sign boards on minor arms at a dist acne of 10m from the edge of main carriageway to regulate the speed of vehicle s entering the venture road T he speed at which drivers operate their vehicles specifically affects two performance measure of the high way frameworkportability and safety. Higher speeds accommodate bring down travel times, a measure of good versatility. In any case, the relationship of speed to safety is not as clear c ut. It is hard to separate speed from other characteristics including the kind of highway faculty. Signage:

Road signages are critical to guarantee smooth traffic stream with no hindrance or accident. Road signs give out various messages concerning the road and what you as a driver should expect on the road. If took after legitimately, road signs help keeping up train on the road. If the signage for the 2w, autos, and trucks is available at the particular road than it is evaluated as adequate.

Drainage:

Pucca Drain is given in Urban Areas/Service Roads which are in advance. It is seen that Gratings are to be given to outfall of water in the drain. These drain ought to be secured to guarantee safety of pedestrian

Footpath And Pedestrian Accessibility:

The kind of pavement is important for the vehicle if the quality of pavement isn't great than its cause the accident. at the tonk road the sort of pavement is great when the solid/interlocking piece/tar/asphalt is used. It is fair when tiles is used and poor when use the unpaved surface. And stature of the pavement is also important. Generally the standard size of The pavement is 150mm. if the tallness of pavement is used at the road is more than 150mm than it's bad .cleanliness and maintenance of footpath is also important factor for the road safety.

A convergence in a traffic stream may be of various sorts, for example, Signalized, Manually controlled and Unsignalized.in Signalized sort of crossing point if Pedestrian phase is given then it is rated as great otherwise rated as poor.in manually controlled convergence if Police controlling is available then it is great otherwise rated as poor.in unsignalized if stop sign is given then rated as great otherwise rated as poor. He intersections encompassed by a roundabout are considered as safe intersections. Roundabouts limit the quantity of improvements and struggle centers inside the crossing point with a specific end goal to diminish the likelihood of crashes and decrease delay the performance of a signalized convergence is judged on the basis o its signal planning.

Lighting Arrangement:

Light after dark (perceivability to walk) is great if the post to shaft distance is 20m and it is fair when distance is 20-40m and it is poor when the distance is more than 40m

Traffic And Transportation:

The motivation behind this review was to investigate the interrelationship between driver distraction and characteristics of driver behavior associated. Research on the three-phase traffic theory on behavioral driving suggests that various characteristics associated with proficient traffic stream may be affected by driver distraction. Past reviews have been restricted, in any case, by the fact that researchers typically don't allow participants to change lanes, nor do they account for the impact of varying traffic states on driving performance (in realistic settings). So in simulated driving conditions these situations could be easily measuredThis think about has been partitioned into two parts. In the initial section, the review analyzed the nature and seriousness of various hazard taking practices e.g. near crash or crash inclination in a simulated driving condition. The participants data was obtained on the behaviors and parameters associated with above said behavior, for example, data on the repeat duration, criticalness, and seriousness of lane changes in regard to maneuver sort, bearing, and other classification variables. A sub set of the full data set was then analyzed in greater profundity, with variables, for example, crashing behavior, lane changing, traffic signal violation and so on. The second part of this review analyzes the driver behavior in simulated driving condition under various distraction prologue to recognize the major wellsprings of distraction that add to traffic accidents or near accident situations and creating taxonomy of the most perceived distractions. This concentrate also chose the repeat of various distractions under simulated driving condition and therefore investigated the impact of various driver distractions on driving performance. Based on clinical approach the crash data driver behavior and conditions were analyzed. Further, the impact and repeat of crash factor was analyzed when the driver was incorporated into the secondary task i.e. talking in the cell phone, doing SMS in remote while driving

From the present data analysis this is amply clear that 63 for each penny drivers did not crash their simulated vehicle with any dynamic or static shocks on simulated road condition while 37 for each penny drivers were not safe as they crashed their simulated vehicle appeared in the Traffic Further, it has been found that two percent drivers crashed their simulated vehicle with other articles (static and engine) 10 times to 20 times which is demonstrating aggressive driving attitude among drivers.

V. CONCLUSION

Suggestion incorporate end of old markings; establishment of preemptive guidance signs establishment of thunder strips earlier and then afterward a sight-binding curve ;establishment of speed breaking point signs and speed radar for speed confine authorization. Movement of roadside security boundaries at areas where there are short openings between sequential hindrances and establishment of road prosperity impediments before road hardware examined routinely by roadway representatives. The road models are allowing low speeds 50kmph. The normal speed of vehicles was 60-80 Kmph at the tonk road its causes the accident. The lighting condition is adequate at the tonk road, the light is evident to walk around diminish and pedestrian intersection. Pathway and pedestrian openness condition like as asphalt sort, stature of trail, cleanliness and upkeep of pathway, accessibility of intersection and so on isn't adequate.

REFERENCES

- [1] Dept. of Civil Engineering & Head, Centre for Transportation Systems (CTRANS), Indian Institute of Technology Roorkee-, India, Journal of Transportation Engineering of road safety audit for four lane national highway.
- [2] Department of Transportation Planning and Engineering, School of Civil Engineering, National Technical University of Athens, 5, Iroon Polytechniou St., 15773 Zografou Campus, Greece, Journal of Transportation Engineering of Road safety audit on a major freeway: implementing safety improvements.
- [3] Spring Gary S., P.E., M.ASCE. "Road Safety: Discussion of State of Practice". Journal of Transportation Engineering @ASCE/May 2005/329-332.
- [4] The check list of urban road safety tool kit . as per Indian road Congress specification.
- [5] Highways Agency, 2003, HD19/03 Road Safety Audit (Design Manual for Roads and Bridges, Vol.5 Assessment and Preparation of Road Schemes, Section 2: Preparation and Implementation, Part 2).
- [6] IHT, 2008, Road Safety Audit, London UK: Institution of Highways and Transportation.
- [7] Transportation Research Board (TRB) (2012)
 "Human Factors Guidelines for Road Systems" NCHRP Report 600 (Second Edition). Washington D.C.
- [8] Transportation Research Board (TRB) 2010b. White Papers for the web Stakeholder Workshop for Toward Zero Deaths: A National Strategy on Highway Safety, August 25–26, Washington, D.C. [White paper on Safer Infrastructure (White paper No.6)].
- [9] IRC: SP: 88-2010. "Manual on Road Safety Audit".

Indian Road Congress, New Delhi, India.

- [10] National Co-operative Highway Research Program (2004), Road Safety Audit, NCHRP, Synthesis, 336.
- [11] Hauer, E., Harwood, D.W., Council, F.M. and Griffith, M.S. (2002), "Estimating Safety by the Empirical Bayes Method: a Tutorial", Transportation Research Record 1784, pp. 126.
- [12] Hazardous Road Locations: Identification and Counter Measures: OECD, Paris, 1976.
 13.Hiderbrand, E. And Wilson, F., "Road Safety Audit Guidelines", UNB Transportation Group, 1999.
- [13] Jacobs, G. D. & Palmer, C. J. (1996), "Road Safety in the Emerging Nations," Intertraffic Middle East '96 Safety Symposium, Dubai, 24-25 November 1996.
- [14] Jacobs, G. D. & Baguley C. J. (1997), "Towards Strategy of Improving Road Safety in Developing Countries," Annual Review 1996, Transport Research Laboratory, UK. Regional Health Forum – Volume 8, Number 1, 2004 51.
- [15] Jacobs, G. D. & Thomas, A. A. (2000), "Road Safety as a Global Problem," Sixty-fifth Road Safety Congress, 6-8th March 2000.