NOVEL EFFICIENT ROUTING ALGORITHM FOR VANET USING BMFR

Bhragu Krishna Shakit¹, Sameeksha Chaudhary², Dushyant Singh³

¹M.Tech Scholar, ^{2,3}Assistant Professor,

Chandravati Educational CT Group of Institutions, Bharatpur, Rajasthan, India

Abstract: Vehicular Ad hoc organize (VANET) is an increasing field of research and laid purpose behind some more up and coming advances like Intelligent Transport Systems (ITS). Routing in VANETs expect earnest part in execution of networks. Geographic routing is an engaging decision for Wireless sensor networks (WSNs) because of its low completed head and vitality use, anyway is inefficient in commonsense limitation conditions. Arranging frameworks are certainly free in light of dubious range estimations and location errors lead to poor execution of geographic routing with respect to packet delivery ratio (PDR) and vitality proficiency. In this composition, we will propose a novel, low multifaceted nature, mistake strong geographic routing method, expected to capably make usage of existing system information and to successfully course packets when restriction is incorrect. Next bounce determination depends on the biggest separation to goal (limiting the quantity of sending jumps) and on the most diminutive assessed blunder figure related with the think neighbor encourages. Keywords: MFR,BMFR, Geographical Routing.

I. INTRODUCTION

Vehicular system could work to end up ideal for road route security close by various present day applications [1]. Remote association structure have permitted a large portion of the purposes of enthusiasm inside our lives, and moreover extended our customary execution additionally. With respect to a remote structure, ivc have distinctive indispensable points: reduced inactivity in view of speedy association, greater protection and having no administration charges [1]. Adhoc networks perform without an elucidated set spared system. VANETs overseeing 802.11-composed wlan movement today increased noteworthy intrigue. For the inspiration driving why that automobiles created with Wi-Fi furnish mean the versatile center points (hosts). Internetworking in VANETs has been accomplishing loads of value in the last number of years. Its rising quality has been recognized by colossal auto makers, administrative associations, and additionally the informative system. For example, vehicular system can be utilized to know help about the visitor's jams, giving greater straightforwardness close by execution. Anyway elsewhere by which there is probability of remote association structure to make a marvelous impact could be the place of between vehicular correspondences (ivc). Intervehicle association (ivc) is making impressive enthusiasm from the examination region and additionally the vehicle advertise, by which it'll pleasing in offering cunning transport system (its) nearby drivers despite guests relate

administrations. Vanet is an emerge class of Mobile extraordinarily selected system (Manet) to have transmission among the nearby cars and also between the cars. Vanets are the target for creators to expecting to make cars in to astute solace applications. Applying Wi-Fi things, the common intime information (for case conditions, visitor check et cetera) must be gotten by adequately and a great part of the time multi-skip data movement. VANETs have made it be less troublesome striving for configuration of different prosperity, comfort and undertaking applications. Crash careful, road put receptors and per clients upgrades things the driver fundamental information to pick the most ideal route in the demonstration to maintain a strategic distance from the visitors floods despite scenes. The particular characteristics related with vanets engage the introduction of appealing creative administrations.[2].

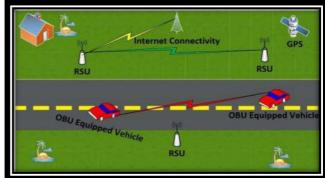


Fig 1. VANET Comunication

II. COMMUNICATION ARCHITECTURE

Communication composes in VANETs can be classified into four sorts. The class is firmly identified with VANETs components as portrayed previously. Figure 2 depicts the key functions of every communication compose [3].

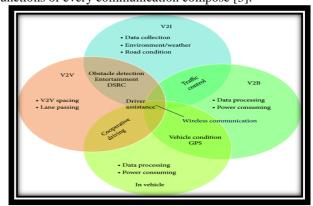


Fig 2 Communication types Functions.

- In-vehicle communication, which is increasingly fundamental and crucial in VANETs investigate, suggests the in-vehicle domain. In-vehicle communication framework can perceive a vehicle's execution and especially driver's weariness and drowsiness, which is fundamental for driver and open security. [4]
- Vehicle-to-vehicle (V2V) communication can give an information trade stage to the drivers to share information and warning messages, so as to broaden driver help.
- Vehicle-to-road infrastructure (V2I) communication is another significant research field in VANETs.
 V2I communication enables constant activity/atmosphere invigorates for drivers and gives ecological sensing and monitoring. [4]
- Vehicle-to-broadband cloud (V2B) communication infers that vehicles may pass on by methods for wireless broadband instruments, for instance, 3G/4G.

III. RELATED WORK

Priya Mishra, et. Al 2017 [5] states that Position-based routing conventions are by and large recognized gainful answer for routing in MANETs. The main component of position-based routing conventions is to use eager forwarding systems to course information. The covetous forwarding strategies select a center point, either having most outrageous advancement towards destination (isolate based principle) or minimum deviation with line among source and destination (heading based methodology). The essential procedure minimizes the bounce count in a route and then again, second strategy minimizes the spatial separation among source and destination. The separation based routing significantly influences the choice of strong center and the bearing based routing expect an important part to increase the trustworthiness of course towards destination. Subsequently, in this paper makers propose a weighted forwarding technique, which combines both the choice, plans to pick a perfect next forwarding center in a range. The reenactment results exhibit that the proposed scheme performs better than anything existing position-based routing conventions.

D. Sam et. al 2015, [6] told that with the speedy extension of engine vehicle use, road wellbeing is becoming a troublesome issue in the past couple of decades. Road individual by walking injuries and passing rate is rising firmly. The exploration on movement disasters points out to a concentration of mishaps in "Dim Spots". Accident dim spots may be caused in view of sharp corners in straight road, drench inclines, a covered intersection, hid warning signs or circumstances where the oncoming activity is hidden. Regardless, the exploration on road security has not yet found an answer for the issue.

The accounts of movement incident cases set up conditions between the disaster and the response time of the individual by walking and additionally driver. This is mainly a result of instant responses caused by solidify while facing a continuous possibly perilous circumstance. Writers give an answer by proposing a VANET based driver ready

framework. A caution given to the drivers ahead of time gives a better plausibility for the drivers than react in a course as to evade setbacks. The framework is outlined by including body sensors as a component of the VANET. The signs gotten by the vehicular center points in the VANET are given as input to the ready framework. The driver is advised which in turn quickens his response time. The framework was imitated and it was seen that the chances of mishap definitely diminishes with the ready framework.

R. Hussain et. al 2013 [7], communicated that the foreseen dream of trustworthy, safe, and content with driving learning is yet to wind up reality since vehicle industries are testing their waters for VANET (Vehicular Ad Hoc NETwork) arrangement. For any situation, by and by, security and protection issues have been the main driver of hindrance in VANET sending. Starting late, VANET advanced to VANET-based fogs due to assets rich top of the line autos. Before long, Hussain et al. defined distinctive outline frameworks for VANET-based fogs. In this paper, creators go for a specific structure particularly VuC (VANET using Clouds) where VANET and CC (Cloud Computing) coordinate in light of each other keeping the true objective to give VANET customers (simply more precisely supporters) with administrations.

Creators propose a lightweight protection mindful denial and course tracing instrument for VuC. Signals broadcasted by vehicles are put away in cloud infrastructure as cooperation from VANET and in the wake of processing, cloud gives VANET supporters administrations. Disavowal experts can renounce and take after the path taken by the target center point for a predetermined timespan by exploiting the signals put away in the cloud. Our proposed scheme is secure, jam restrictive protection, and is computationally less exorbitant than the heretofore proposed plans.

IV. PROPOSED WORK

Border-node based Most Forward within Radius Protocol (B-MFR)

Next bounce forwarding procedure like covetous forwarding plan for a linear system does not reinforce well in exceedingly portable system like VANET so to vanquish this inconvenience MFR, compass routing et cetera have been used to upgrade non-linear system in profoundly thick condition.

The B-MFR utilizes the border-node to abstain from using interior nodes within the transmission keep running for additionally transmitting the packet. This protocol picks the border-node as a next jump node for forwarding the packet from source to destination.

MECHANISM

Assumptions-

- Only border nodes are utilized for forwarding the message packets.
- Forwarding direction is towards destination (No Backward Forwarding is permitted).
- Vehicles (gestures) are outfitted with sensors, GPS beneficiaries and advanced maps.

- Wireless specially appointed communication frames between vehicles for communication reason.
- No other communication infrastructure is accessible.
- Only Message based communication happens between nodes.
- Maximum forwarding distance is constantly settled.

In this protocol a packet is sent to the border node with the best advancement as the separation among source and destination foreseen onto the Euclidean line pulled in from source to destination.

Case In figure 3 node An is the border node of source S, since the node An is the border node of S (most extraordinary transmission extent of S forward way) and A has the best advancement remove Sà where À is the projection of An on SD. Thusly, An is picked as the following forwarding bounce node. By and by node A gets the message from node S. By and by A will use a comparative procedure for forwarding the message to advance node B and after that B will finally passes on the message to the destination D.

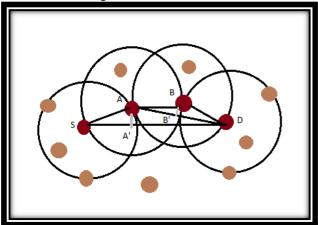


Fig 3 B-MFR forwarding Method

STEPS-

- 1. x=S
- 2. Now check, if the destination is in communication range R_0 ; if YES then forward the message else exit.
- Compute Euclidean distance of all nodes in set of neighbors of current forwarding node from source node to set of selected candidate nodes.
- 4. For all $N_i \in y$, $i \leftarrow 1$ to n { if (distance of N_i from $x == R_0$) { $z = z \cup N_i$ } }
- 5. Find the projection of all nodes in z on X-axis.
- 6. Select the next neighbor node N_b having highest projection(X-value) as p.
- 7. x = p (next neighbor node is selected as source)
- 8. Repeat step 1 to 6
- 9. End.

V. CONCLUSION

Vehicular uncommonly appointed networks have recently been considered and various protocols have tried to give answers for nature of administrations in adaptable networks, yet trading off vitality efficiency and memory assets for better throughput makes geographic routing lose its edge over various calculations. More valuable arrangements are required which keep up vitality utilization low and secure the bundle movement extent notwithstanding when nodes are convenient.

Future Scope of the paper, will get a kick out of the opportunity to broaden the work on the security examination and utilization in the VANET. Security is an issue of genuine stress in military applications especially, yet most position based routing protocols have not been totally made to how much this viewpoint is totally investigated and joined.

REFERENCES

- [1] Er. Jayant Vats,Dr. Sonal Sharma,Dr. Gaurav Tejpa,"Review on Various Routing Protocols in VANETS",International Journal of Advanced Research in Computer Science,2017
- [2] Nitika Phull, Dr. Tanupreet Singh Preet,"A Review paper on VANETs",International Journal of Latest Engineering Research and Applications ,2017
- [3] Wenshuang Liang, Zhuorong Li, Hongyang Zhang, Hongyang Zh, "Vehicular Ad Hoc Networks: Architectures,Research Issues, Methodologies, Challenges, and Trends",International Journal of Distributed Sensor Networks,2015
- [4] Shivani Rana,Swati Rana,Kamlesh,C. Purohit,"A Review of Various Routing Protocols in VANET",International Journal of Computer Applications,2014
- [5] Priya Mishra, Charu Gandhi, Buddha Singh, "An Improved Greedy Forwarding Scheme in MANETs", 2017
- [6] D. Sam, E. Evangelin and V. C. Raj, "A novel idea to improve pedestrian safety in Black Spots using a hybrid VANET of vehicular and body sensors," International Conference on Innovation Information in Computing Technologies, Chennai, 2015
- [7] R. Hussain, F. Abbas, J. Son, H. Eun and H. Oh, "Privacy-aware route tracing and revocation games in VANET-based clouds," 2013 IEEE 9th International Conference on Wireless and Mobile Computing, Networking and Communications (WiMob), Lyon, 2013
- [8] H. Kaur and Meenakshi, "Analysis of VANET geographic routing protocols on real city map," 2017 2nd IEEE International Conference on Recent Trends in Electronics, Information & Communication Technology (RTEICT), Bangalore, 2017
- [9] S. E. Carpenter, "Obstacle Shadowing Influences in VANET Safety," 2014 IEEE 22nd International Conference on Network Protocols, Raleigh, NC, 2014

- [10] G. Farrokhi and S. Zokaei, "Improving safety message dissemination in IEEE 802.11e based VANETs using direction oriented controlled repetition technique," 2014 IEEE 21st Symposium on Communications and Vehicular Technology in the Benelux (SCVT), Delft, 2014
- [11] Jinwoo Nam, Seong-Mun Kim and Sung-Gi Min,
 "Extended wireless mesh network for VANET with
 geographical routing protocol," 11th International
 Conference on Wireless Communications,
 Networking and Mobile Computing (WiCOM
 2015), Shanghai, 2015
- [12] Deeksha, A. Kumar and M. Bansal, "A review on VANET security attacks and their countermeasure," 2017 4th International Conference on Signal Processing, Computing and Control (ISPCC), Solan, 2017.
- [13] A.Upadhyay, M. Sindhwani and S. K. Arora, "Cluster head selection for CCB-MAC protocol by implementing high priority algorithm in VANET," 2016 3rd International Conference on Electronic Design (ICED), Phuket, 2016.
- [14] Shivashankar, B. H. Chowdary, G. Kaur, A. Kumari and C. K. Reddy, "Design and development of new apparatus in VANETs for safety and accident avoidance," 2016 IEEE International Conference on Recent Trends in Electronics, Information & Communication Technology (RTEICT), Bangalore, 2016.
- [15] A.Malathi and N. Sreenath, "Multicast routing selection for VANET using hybrid scatter search ABC algorithm," 2017 IEEE International Conference on Power, Control, Signals and Instrumentation Engineering (ICPCSI), Chennai, 2017.